Mapping the Impacts of the Sackett Decision on WI Wetlands – A Risk Assessment

Tom Bernthal March 19, 2024



Our Mission

Wisconsin's Green Fire advances science-informed analysis and policy solutions that address Wisconsin's greatest conservation challenges.

Our Vision

Wisconsin's citizens enjoy the benefits of clean water, clean air, and healthy ecosystems through scientific and thoughtful management of natural resources.





Wisconsin Historically Had Robust **Wetland Protection Laws**

- Beyond the scope of today's discussion
- There will be some erosion of protections in WI due to the **Sackett** decision
- * The loss of wetlands and streams nationally will affect water quality, public safety and fish and wildlife



@ CanStockPhoto.com



WI Green Fire and TNC Collaboration

- We are working to assess and map the impacts of the <u>Sackett</u> decision
- This information will, hopefully, inform future public policy decisions on both the state and national level



Lower WI State River DNR



Key Phrases in Sackett v EPA

To be regulated under the Clean Water Act wetlands must:

- Be "Indistinguishable" from waters of the US
- Have a Continuous surface connection to waters of the US



Lower WI State River DNR



Mapping Key Phrases

- * WWI Hydrologic Modifiers that are WOTUS
 - L Lacustrine and R Riverine
- WWI Hydrologic Modifier that is NOT WOTUS
 - K Wet Soil, Palustrine
 - WWI Hydrologic Modifier that is SOMETIMES WOTUS
 - H Standing Water, Palustrine
 - H with NWI+ Flow Path Modifiers of Throughflow, Outflow, Bi-Directional is WOTUS
 - H with Inflow, Connection Intermittent is NOT WOTUS





Tom Bernthal & Nick Miller

Co-authors: Joanne Kline, John Wagner, Chris Smith, Max Axler, Matt Matrise, Michele Kille, Matt Silveira, Patricia Moran, Sally Gallagher Jarosz, Josh Brown








Methods: Watershed 'Needs' Step 1

Wetland Map Data

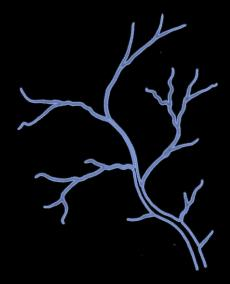
- Wetland location/extent
- Wetland types
- Water regime
- etc.





Watershed Context Data

- Landscape Position
- Landform
- Waterbody type
- Waterflow path





Flood Abatement
Fish & Aquatic Habitat
Sediment Retention
Nutrient Transformation
Surface Water Supply

Assessing Past and Present Wetland Services

LLWW Classification and Expert Group Judgements

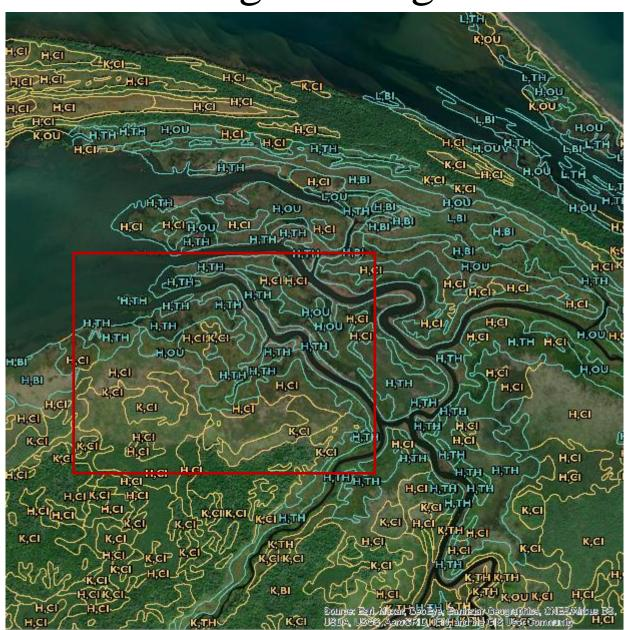
- Landscape Position: Lentic, Lotic, Terrene
- Landform: Floodplain, Fringe, Basin, Flat, Slope
- Waterbody: River, Stream, Lake, Pond, NA,
- Waterflow Path: Inflow, Outflow, Throughflow, Bi-directional, Intermittent;
- "entrenched," "artificial" and other modifiers can be added



Kakagon Sloughs



Kakagon Sloughs



Lake Puckaway



Wisconsin River

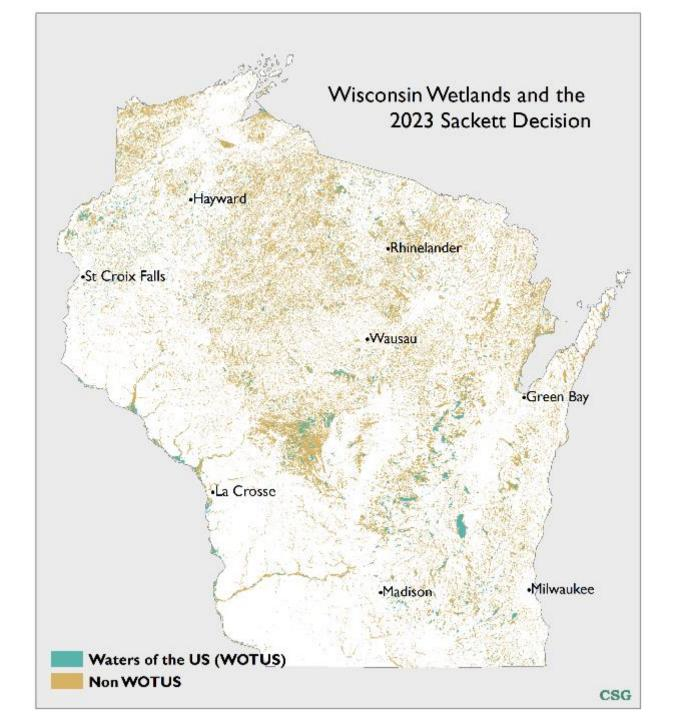


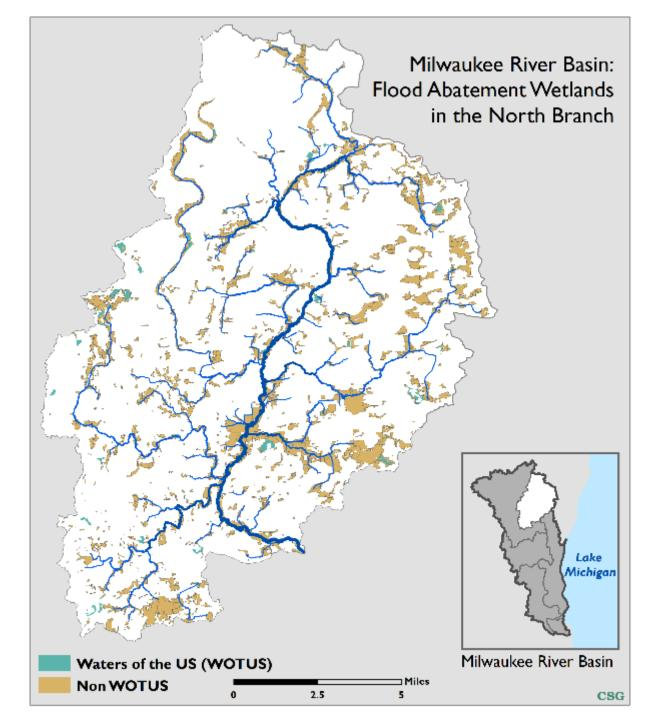
Public Benefits at Risk Due to the Sackett Decision

 Wetlands Left Federally Unprotected by Sackett Decision And Their Public Benefits

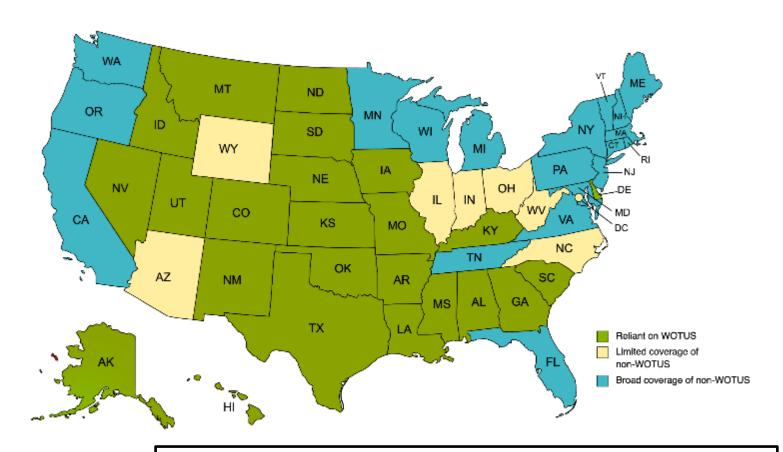
	All Wetlands	Federally Unprotected Wetlands (Not WOTUS)	Public Benefits of Federally Unprotected Wetlands (based on Wetlands by Design)		
			Flood Control	Water Quality	Fish and Aquatic Life Habitat
Millions of Acres	6.4	5.6	4.4	3.7	5.0
Percent Total	100%	88%	69%	58%	78%







Most States Do Not Have Residual Wetland Protection Laws



Environmental Law Institute- James McElfish May 2023



For More Information

- "Opportunities Now 2.0:
 Wetlands and Waterways in WI:
 Navigating Changes to the
 Federal Waters of the US Rule"
 https://wigreenfire.org
- New pub on Sackett this Fall?
- Wetlands by Design <u>https://freshwaternetwork.org</u>



Lower WI State River DNR

