

United States Department of Agriculture



Wetlands in a Watershed/Landscape Context – Vegetation & Wildlife

August 15, 2018 - Kendra Moseley, Regional ESS, Soil Science Division Natural Resources Conservation Service



Vegetation in Wetlands



Vegetation as an Indicator of Hydrology **Vegetation Adaptations Vegetation Abundance Vegetation Functional Groups Vegetation Distribution Other Species that Influence** Wetlands



Natural Resources Conservation Service





Vegetation in Wetlands (a) (b) (b)

What is the Vegetation Illustrating About the Water Flow from the Landscape/Watershed Scale?

Vegetation in wetlands are a primary indicator of the hydrology

Some of the key ways vegetation can help understand the water across the landscape:

- Vegetation Adaptations
- Vegetation Functional Groups
- Vegetation Abundance
- Vegetation Distribution



Natural Resources Conservation Service



Vegetation Adaptations

There are many ways that some plants have adapted to water conditions, some of these adaptations include**:

- Ability to float on top of the water
- Large leaves to capture more sunlight
- Waxy leaves that protect them from the water
- Air spaces in stems to help hold the plant up in water
- Ability to reproduce asexually or through spreading rhizomes or stolons
- Tolerates little to no oxygen in the water/soil

- Tolerates water fluctuations/tidal/etc.
- Flexible stems that allow the plant to bend during high velocity water or wind events
- Efficient roots that are densely packed with seeds
- Seeds that are easily dispersed by the wind or water
- Aerial roots
- Vegetative parts are able to absorb nutrients and water, making roots less essential

Natural Resources Conservation Service





Vegetation Adaptations 🖉 🖉 🖉 🖉 🎸






Vegetation Adaptations () () () ()

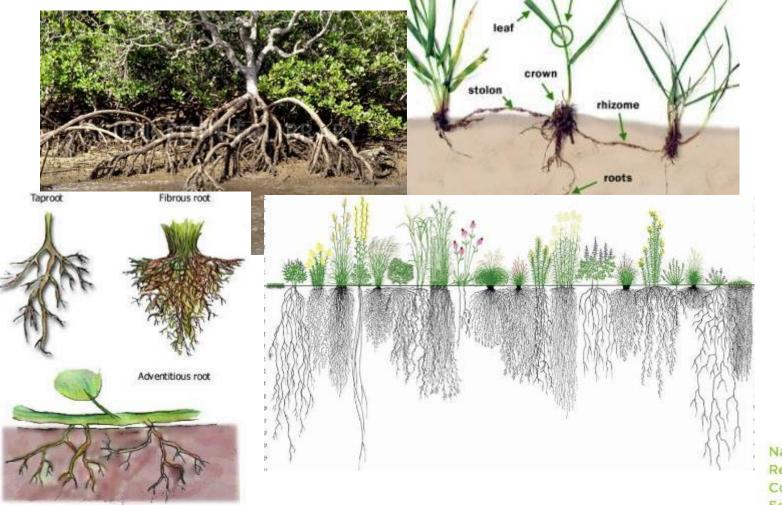
Some wetland adaptations also include:

- pH (acidic/alkaline)
- Chemical composition (salts, heavy metals, etc.) •





Vegetation Adaptations - Roots 🝐 🖉 🎸



Natural Resources Conservation Service

Roots



Vegetation Functional Groups

Water Indicator Functional	
Groups (abbreviation)	Ecological description (Lichvar and Minkin 2008)
Obligate (OBL)	Almost always is a hydrophyte, rarely in uplands
Facultative Wetland (FACW)	Usually is a hydrophyte but occasionally found in uplands
Facultative (FAC)	Commonly occurs as either a hydrophyte or non-
	hydrophyte
Facultative Upland (FACU)	Occasionally is a hydrophyte, but usually occurs in
	uplands
Upland (UPL)	Rarely is a hydrophyte, almost always in uplands.



Nymphoides pelata



Carex scoparia



Balsamorrhiza sagittata Deschampsia caespitosa



Cornus drummondii

Natural Resources Conservation Service



Vegetation Abundance

The abundance of vegetation can be a useful indicator of the hydrology and characteristics of a wetland.

Abundance can be evaluated as:

- Density
- Cover
- Biomass
- Relative amounts of different functional groups



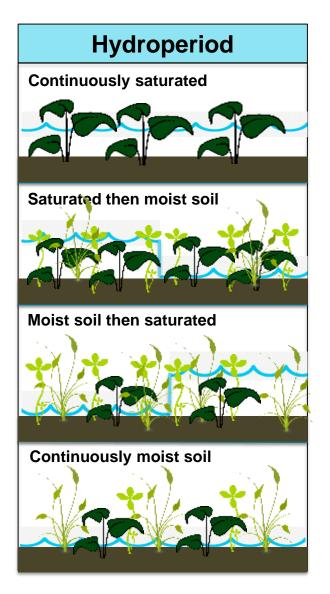
These types of abundance measurements can be valuable indicators of the over-riding hydrology and foundational characteristics of the wetland.

Natural Resources Conservation Service





Vegetation Abundance



Vegetation Response

- Lowest species diversity
- High density of obligate species
- Usually perennials with no annuals
- Mid-range species diversity
- High density of obligate species
- Perennials dominate; with little to no annuals
- Mid-range species diversity
- Low density of obligate species
- Mid-range density of annuals
- Highest species diversity
- Low density of obligate species
- Annuals with fewer perennials

**Adapted from Mitsch & Gosslink 2007

Natural Resources Conservation Service



Vegetation Distribution 👌 🛆 실 🖉

Evaluating the various distributions of functional groups in wetlands can provide information on:

- Periods of inundation
- Depth to water table
- Water source
- Nutrient content of the water/soils
- Landscape position/topology

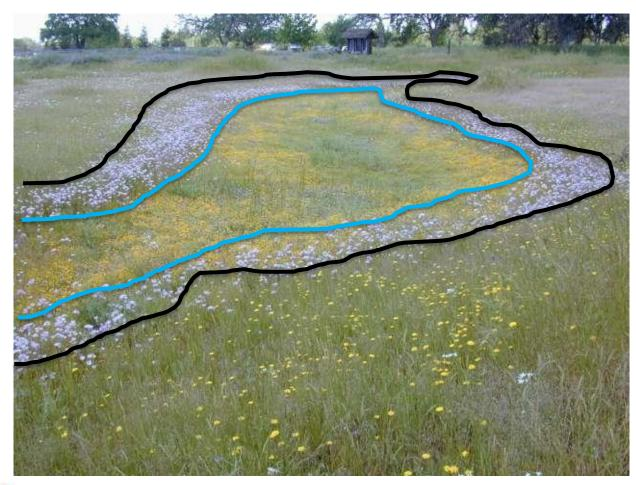


Natural Resources Conservation Service





Vegetation Distribution 🖉 🖉 🖉 🖉 🎸



Rings of vegetation -

Middle collects most water

Next ring of vegetation gets a bit less water

Natural Resources Conservation Service



Vegetation Distribution 0 0 0 0 0 0



Natural Resources Conservation Service



Vegetation Distribution 心 心



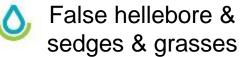
Willow patch

Small isolated area dominated by a facultative wet species

Sedges & rushes patch

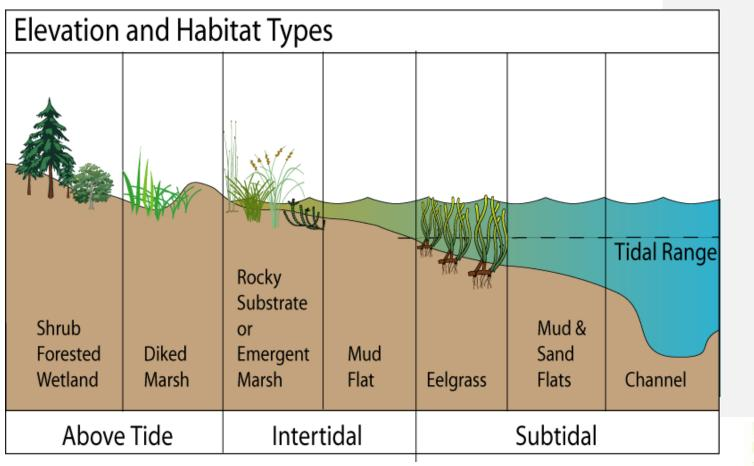
Small, lower area of the meadow (depressional) that is dominated by a obligate species

Natural Resources Conservation Service



Large area dominated by facultative wet & facultative species





Natural Resources Conservation Service





Influences from Other Living Organisms



Natural Resources Conservation Service





Influences from Other Living Organisms

